


Aerial Imagery

Swain Property Sanbornton, ±320 acres



All boundaries and locations are approximate. Source: DOT 2015

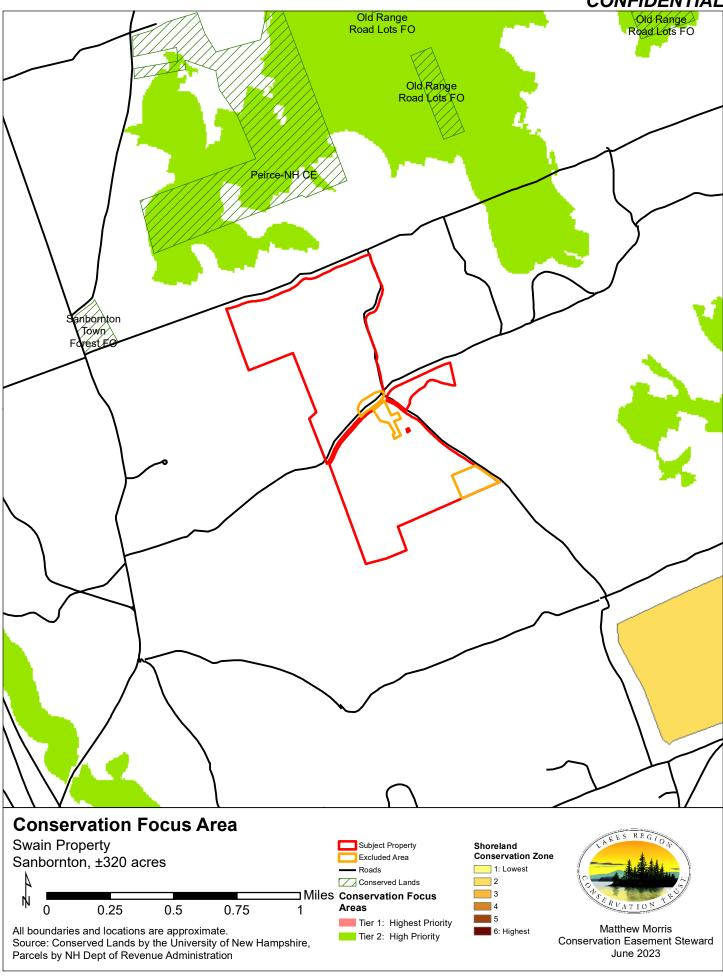
Legend

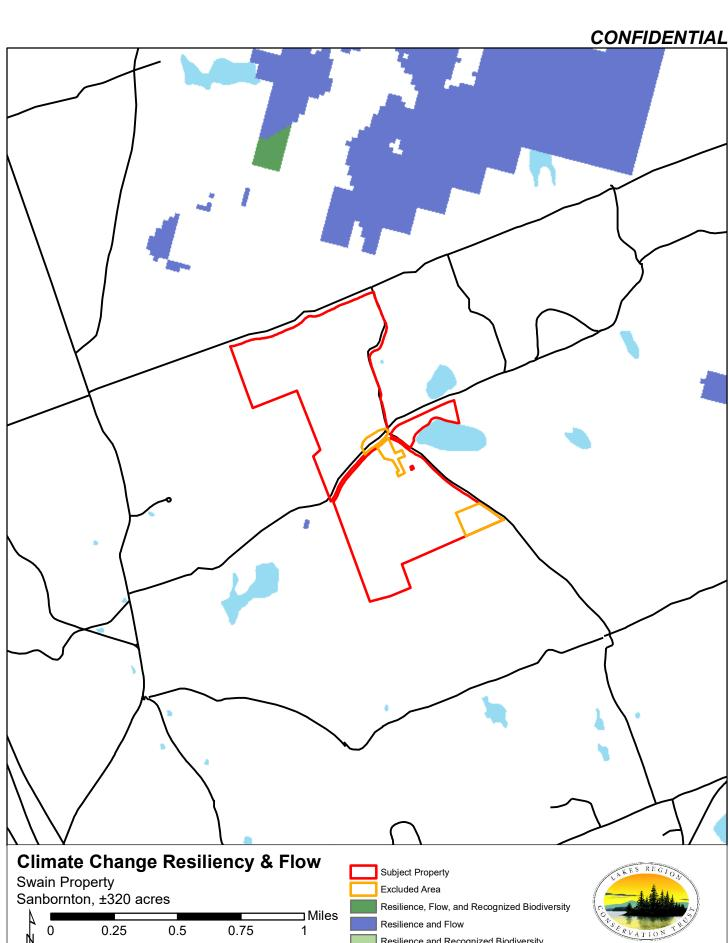
Conservation Easement Boundary Proposed Excluded Areas



Matthew Morris Conservation Easement Steward June 2023

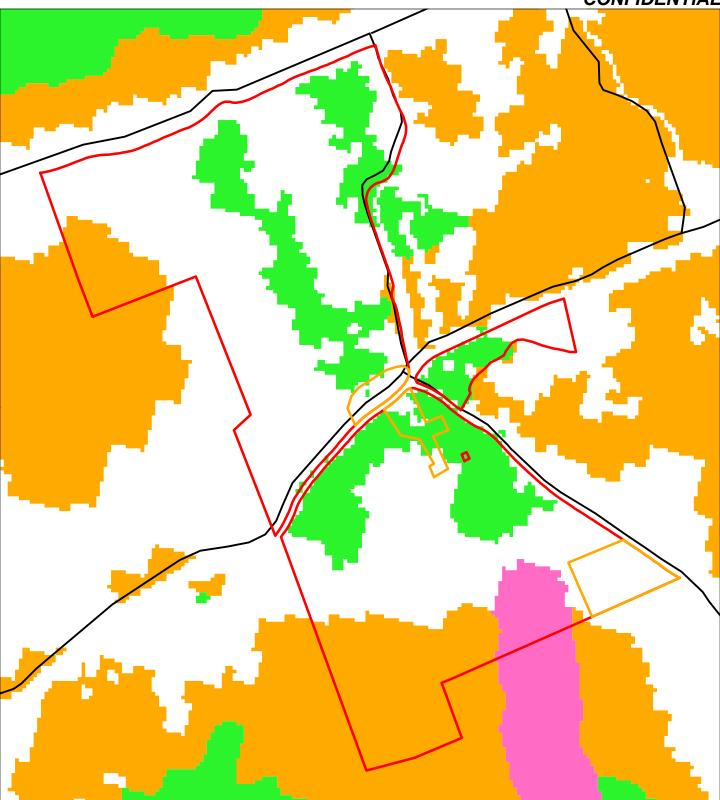
CONFIDENTIAL





Resilience and Recognized Biodiversity All boundaries and locations are approximate. Water Bodies Source: Climate Change Resiliency Data by Matthew Morris Roads Conservation Easement Steward The Nature Conservancy (2016). Parcels by June 2023 NH Dept. of Revenue Administration.

CONFIDENTIAL



Wildlife Action Plan

Swain Property Sanbornton, ±320 acres



All boundaries and locations are approximate. Source: NH Wildlife Action Plan 2015: Highest Ranked Wildlife Habitat by NH Fish and Game Department, Wildlife Division, Parcels by NH Dept of Revenue Administration



WAP_2020

Ranked Habitat in New Hampshire

1 Highest Ranked Habitat in New Hampshire

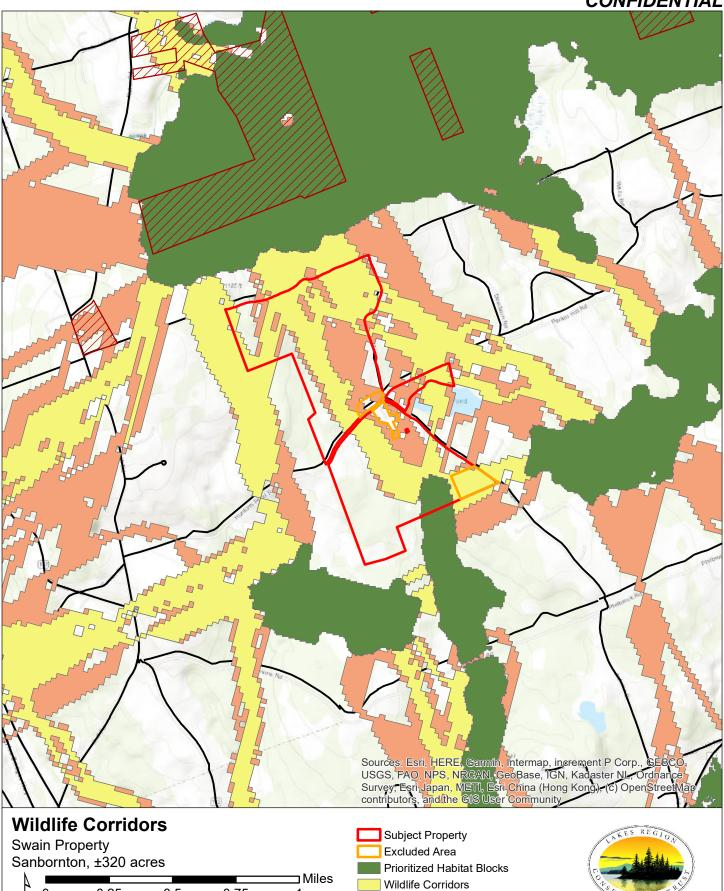
2 Highest Ranked Habitat in Biological Region


3 Supporting Landscapes

Matthew Morris
Conservation Easement Steward
June 2023



CONFIDENTIAL





All boundaries and locations are approximate. Source: NH Wildlife Corridors Map 2022 by NH Fish and Game Department, Wildlife Division. Parcels by NH Dept of Revenue Administration

Wildlife Secondary Corridors

Conservation Land

- Roads



Matthew Morris Conservation Easement Steward June 2023

